

## MESSAGE FROM THE DIRECTOR

Drought, forest health, and wildfires took center stage in 2021. This summer Idaho experienced more extreme weather conditions than the disastrous year of 1910, when fire consumed more than 3 million acres across Idaho and Montana.

Since statehood, we have certainly improved our ability to respond to wildfires. But this season, which is likely the new norm, tested our fire preparedness.

In July, a dry thunderstorm, akin to the storm that helped ignite 1910's conflagration, rolled across Idaho sparking wildfires. Some fires that may have been extinguished quickly burned unchecked because sufficient firefighting resources were not available.

This fire season proved preparing for the future requires more. Fortunately, that work is underway.

We collaborate with partners on fire prevention and preparedness, preposition crucial firefighting resources, require burn permits during closed fire season, and manage endowment forests to be resilient to wildfire.

Entire landscapes, regardless of ownership, are becoming more resilient to fire, thanks to Shared Stewardship and its vast growing partners.

Building firefighting capacity remains a top priority. The Star Fire Analysis, completed in 2020, focused on the investment needed to modernize IDL's fire preparedness program. The goal is to become more self-reliant, resilient, and able to respond to severe fire seasons more effectively.

That analysis recommended \$2.8 million more for ground resources, including additional fireline leadership, engine bosses, seasonal firefighters, and equipment. With the support of the Land Board, plans are in motion to seek this crucial funding.

If we don't do more, consider what's at risk. Our ability to respond quickly to wildfire on the 6.3 million acres we protect will be diminished. Significant investment in our reforestation efforts could be lost, and recreational access to endowment lands could be curtailed. Investment in both fire preparedness and active fuel treatments through No Boundaries Forestry is imperative.

By grace and hard work by IDL's employees, Idaho's timber protective associations, our local and federal partners, the forest products industry and many more, we stopped 2021 from becoming the next 1910. I'm proud of our team and their work to overcome this fire season's challenges.

Dut: T. Mh

Dustin T. Miller | Directo

## **CONTENTS**

#### **01** INTRODUCTION

- 01 Message From the Director
- **03** Philosophy
- **04** Land Ownership
  Office Locations
  Ownership Breakdown
- 05 Idaho State Board of Land Commissioners
- 06 Endowment Fund Investment Board
- 07 The Endowment Beneficiaries
- **08** 2021 IDL Snapshot Executive Leadership

#### **39** ACCOUNTANT'S STATEMENT

- 39 Revenue & Expenditures By Fund Type
- 40 Surface Acres by Asset Class Land Net Income by Asset Class Endowment Lands and Fund – FY21 Values & Net Returns
- 41 Endowment Trust Lands Income Statement Endowment Fund - Permanent Fund Revenue by Endowment and Asset Class Land Bank Revenue by Endowment
- **43** Endowment Fund Statement of Activities
- **45** Endowment Fund Governmental Balance Sheet & Statement of Net Position
- 46 Structure of Idaho's Endowment Assets

#### **09** ENDOWMENT

- 09 Endowment Trust Land Management
- 10 Recreation Opportunities
- **11** Endowment Forestry
- **13** Endowment Real Estate & Leasing
- **15** Endowment Real Estate & Leasing Snapshot
- **16** Advancing with Technology

#### **18** PROJECTS WITH OUR PARTNERS

- **18** Projects with our Partners
- 19 Idaho Shared Stewardship Initiative
- 21 Idaho Shared Stewardship Is No Boundaries Forestry
- 23 Idaho Good Neighbor Authority
- 25 Landowner Assistance
- **28** Partnering to Keep Working Lands Working
- **29** Fire Management
- 30 2021 Fire Season

#### **32 PROTECTING NATURAL RESOURCES**

- **31** Modernizing Idaho Fire
- **32** Protecting Natural Resources
- **33** Lakes & Rivers
- **36** Mining Regulatory and Assistance
- **37** Idaho Oil & Gas Conservation Commission
- 38 Idaho Board of Scaling Practices

02

# **PHILOSOPHY**

Idaho endowment trust land is unique. The lands were given to the state by Congress at statehood, creating a legal trust for the sole purpose of financially supporting specific beneficiaries, primarily public schools. Idaho's constitution requires it must be used to generate the maximum financial return to the beneficiary to which it was granted. For endowment land, any use besides generating revenue is secondary because the Land Board, in its capacity as a trustee, must act with undivided loyalty in the interest of the beneficiary.

# **OUR VISION** \_

The Idaho Department of Lands will be the premier organization for trust management and resource protection in the western United States.

# **OUR MISSION** \_

To professionally and prudently manage Idaho's endowment assets to maximize long-term financial returns to public schools and other trust beneficiaries and to provide professional assistance to the citizens of Idaho to use, protect and sustain their natural resources.

# **OUR VALUES** \_

#### THE IDAHO DEPARTMENT OF LANDS BELIEVES IN...

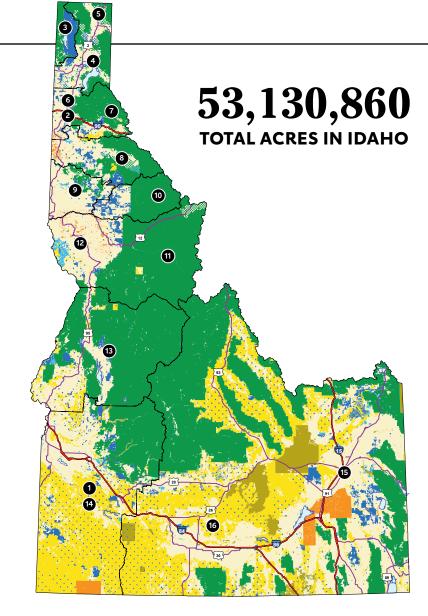
**Stewardship** by making decisions and taking actions that positively affect long-term financial returns for the trust beneficiaries and enhance the health and resilience of Idaho's natural resources.

**Service** by providing exemplary service and delivering programs with professionalism and integrity to both internal and external customers.

**Accountability** by investing in and having an organizational culture and framework that equips, entrusts, and expects employees to make decisions and get things done.

**Cohesiveness** by working as a unified organization in which all employees participate in constructive communication to fully meet our mission.

# LAND OWNERSHIP



#### OWNERSHIP CATEGORY & ACREAGE \*



\*Acreages may differ compared to land ownership analyses conducted by other organizations because of differences in spatial projections and how ownership categories are defined. In this analysis, acreages are rounded to the nearest 100 for all categories except State-IDL. Lands located beneath lakes and streams are not included in this analysis. \*\*Includes 11 other classifications of federal land. \*\*\*Includes lands managed by U.S. Bureau of Indian Affairs and lands within an Indian Reservation boundary that are managed by a Tribe. \*\*\*\*Includes lands managed by Idaho Department of Fish and Game, Idaho Department of Parks and Recreation, and other State ownership.

OFFICE LOCATIONS 1-Boise Staff Office: Boise 2-Coeur d'Alene Staff Office: Coeur d'Alene 3-Priest Lake Supervisory Area: Coolin 4-Pend Oreille Lake Supervisory Area: Sandpoint 5-Kootenai Valley Forest Protective District: Bonners Ferry (part of Pend Oreille Lake Supervisory Area) 6-Mica Supervisory Area: Coeur d'Alene 7-Cataldo Forest Protective District: Kingston (part of Mica Supervisory Area) 8-St. Joe Supervisory Area: St. Maries 9-Ponderosa Supervisory Area: Deary 10-Clearwater Supervisory Area: Orofino 11-Maggie Creek Supervisory Area: Kamiah 12-Craig Mountain Forest Protective District: Craigmont (part of Maggie Creek and Clearwater Supervisory Areas) 13-Payette Lakes Supervisory Area: McCall 14-Southwest Supervisory Area: Boise 15-Eastern Supervisory Area: Idaho Falls 16-Jerome Field Office: (part of Eastern Supervisory Area)

## **ENDOWMENT FUND INVESTMENT BOARD**

# IDAHO STATE BOARD OF LAND COMMISSIONERS

The Idaho State Board of Land Commissioners (Land Board) consists of Idaho's Governor, Secretary of State, Attorney General, Superintendent of Public Instruction, and State Controller.

In 1890, Idaho became the forty-third state of the Union. At that time, Congress granted 3.6 million acres of land to the new State of Idaho for the sole purpose of funding specified beneficiaries, primarily the state's public schools.

The mandate was included in the Idaho Constitution, which states the lands will be managed "in such a manner as will secure the maximum long-term financial return" to the beneficiary institutions.

The Land Board members are the stewards of state endowment trust lands in Idaho and more than \$3.1 billion of endowment funds. These land and financial resources generate tens of millions of dollars annually for the trust beneficiaries.

The Idaho Department of Lands and Endowment Fund Investment Board carry out the executive directives of the Land Board to meet its constitutional trust mandate and other duties.

Under the direction of the Land Board, the Idaho Department of Lands also administers Idaho's public trust lands – the lands beneath the beds of Idaho's navigable lakes and rivers – for the benefit of all Idahoans; ensures protection of water quality and other resources by overseeing forest and mining practices; remediates abandoned mine lands, and provides service and assistance to Idahoans through forestry and fire management programs.

The Land Board also oversees the Endowment Fund Investment Board, Idaho Board of Scaling Practices, the Clearwater-Potlatch Timber Protective Association, and the Southern Idaho Timber Protective Association.



**Brad Little**Governor of Idaho



Lawerence Denney
Secretary of State



Lawrence Wasden
Attorney General



Sherri Ybarra
Superintendent of
Public Instruction



Brandon Woolf
State Controller



**Dustin T. Miller**Secretary to the Board

The nine-member Endowment Fund Investment Board (EFIB) manages, on behalf of the Land Board, the investment of a perpetual endowment fund whose original source is land sale proceeds and the reinvestment of income generated by Idaho endowment trust lands. A staff of four people in Boise oversee the fund and its investment managers. Members of the EFIB are appointed by the Governor and confirmed by the Senate.



Thomas J. Wilford
Board Chairman

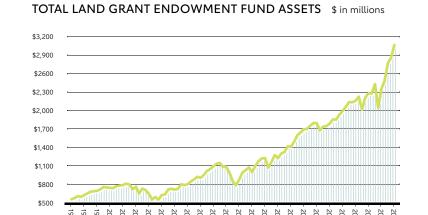


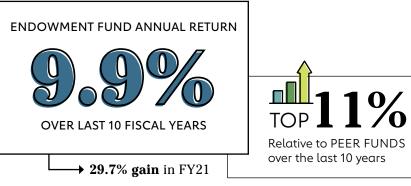
Chris J. Anton
Manager of Investments

# POLICY FOR ENDOWMENT FUND INVESTMENTS AND BENEFICIARY DISTRIBUTIONS

In overseeing the \$3.1 billion endowment fund, it is the policy of the EFIB to make long-term strategic allocations and avoid making tactical shifts. The strategic asset mix of the fund is 66% stocks, 26% bonds, and 8% U.S. real estate. The expected long-term return of this asset mix, after inflation, is approximately 4%.

In determining distributions, a trustee must balance the needs of current and future beneficiaries. It is the Land Board's policy to distribute a conservative estimate of long-term sustainable income, from both the fund and the land, and hold sufficient reserves of undistributed income to absorb predictable down cycles in endowment earnings. It is a priority to avoid reductions in distributions because most beneficiaries depend on them to fund ongoing operations.





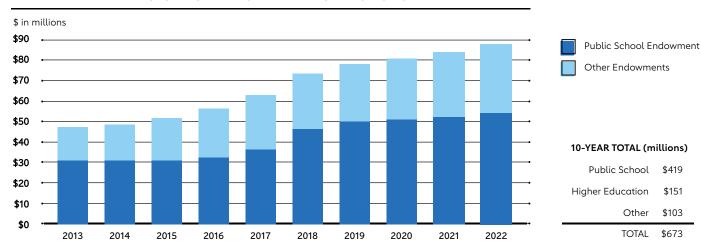


\$3,107,842,560 = TOTAL FUND BALANCE as of June 30, 2021

# THE ENDOWMENT BENEFICIARIES

Idaho's public school system is the primary beneficiary of state endowment trust lands.





All constitutionally designated funds and their beneficiaries are:

- PUBLIC SCHOOL ENDOWMENT **FUND**
- K-12 Education

07

- AGRICULTURAL COLLEGE FUND University of Idaho
- CHARITABLE INSTITUTIONS FUND Idaho State University, State Juvenile Corrections Center, State Hospital North, Idaho State
- Veterans Homes, and Idaho School for the Deaf and Blind
- PENITENTIARY FUND Idaho Department of Correction
- SCHOOL OF SCIENCE FUND University of Idaho
- STATE HOSPITAL SOUTH FUND **Psychiatric Inpatient Care**
- UNIVERSITY OF IDAHO FUND Idaho's Land Grant University
- NORMAL SCHOOL FUND Idaho State University Department of Education and Lewis-Clark State College
- CAPITOL PERMANENT FUND Capitol building (major maintenance)

# 

1,951,800

**SEEDLINGS PLANTED ON 5,238 ACRES** 

**Forest Practices** 

NOTIFICATIONS

21 CONSERVATION LEASES

173 COMMERCIAL LEASES

(industrial, military, recreation,

communication sites, office/retail)

75 RESIDENTIAL LEASES

155 MINERAL LEASES

**39** EXPLORATION LEASES

**512** OIL AND GAS LEASES

176 ACTIVE SUBMERGED

LAND LEASES (e.g., marinas)

10,578 ACTIVE

**ENCROACHMENT PERMITS** 

(e.g., docks)

13,848 BURN PERMITS

**63** FARMING LEASES

1,112 GRAZING LEASES

INSPECTIONS

302 mmbf million board feet **TIMBER HARVESTED** 

1,375 TECHNICAL ASSISTS TO PRIVATE LANDOWNERS

180 ACTIVE TIMBER SALES

acres

6,300,000

PROTECTED FROM FIRE

TOTAL **ENDOWMENT ACREAGE** 

2,477,587

surface acres

3,366,900

mineral acres

\$84,520,800 LEASES

326 PERMANENT \* EMPLOYEES

\* numbers as of July 202

TEMPORARY EMPLOYEES (INCLUDES SEASONALS)

#### **EXECUTIVE STAFF**

**DUSTIN MILLER** DIRECTOR **BILL HAAGENSON** DEPUTY DIRECTOR **SCOTT PHILLIPS** POLICY AND COMMUNICATIONS CHIEF **ANDREA RYAN HUMAN RESOURCES** 

#### **DIVISION ADMINISTRATORS**


MICHELE ANDERSEN OPERATIONS JIM ELBIN TRUST LAND MANAGEMENT

10 MINERAL **EXPLORATION** LOCATION **PERMITS** 

MICK THOMAS MINERALS, PUBLIC TRUST, OIL & GAS



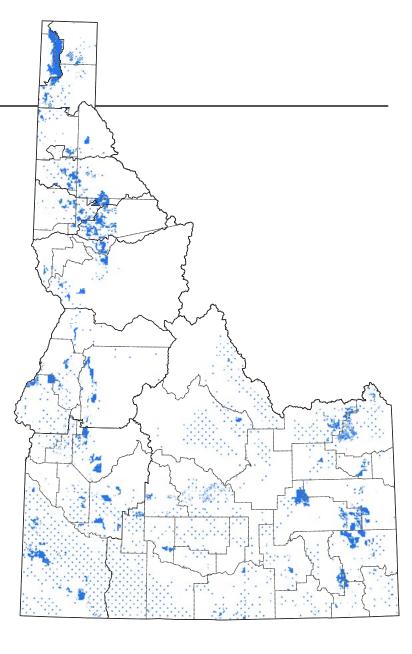
**ENDOWMENT DISTRIBUTIONS** 



\$11.8 million

18 Cottage Sites Sold

# ENDOWMENT TRUST LAND MANAGEMENT



Congress granted
Idaho a checkerboard of
property, the 16th and 36th
sections of each township
("endowment trust lands")
creating a legal trust for the
sole purpose of financially
supporting specific
beneficiaries, primarily
public schools.

The Idaho constitution requires that Idaho endowment trust lands are managed to maximize revenue for the beneficiaries. This is different from the management approach by federal land managers who must always take into consideration a diversity of uses. The Land Board's undivided loyalty is to the beneficiaries who own the endowment land.

The department is the Land Board's administrative arm charged with the day-to-day management of these lands. IDL generates revenue from endowment lands through timber sales, and by leasing the lands for grazing, farming, conservation, communication sites, recreation, residential/commercial real estate, and minerals.

The Timber Bureau oversees the management and stewardship of the timber asset. The Real Estate Bureau is responsible for leasing, land acquisitions, exchanges and disposition of certain lands, including the sale of endowment cottage sites and commercial properties. It also oversees the reinvestment of money into new endowment lands such as timberland and road easements.



# RECREATION OPPORTUNITIES



#### **FY21 RECREATION PROJECTS**

#### SOUTHWEST SUPERVISORY AREA

- Grade and gravel Steamboat camping area entrance
- Trail reroutes & improvements

#### **EASTERN SUPERVISORY AREA**

- Trail reroutes & mitigation
- Trail cattleguard installation

#### MICA SUPERVISORY AREA

 Fencing, signing and rehabilitation of unsustainable routes While their undivided loyalty is to the beneficiaries, Land Board recognizes the importance of recreation to the people of Idaho. Land Board policy allows for public recreation on endowment lands, provided those activities do not degrade the lands, interfere with management activities, or otherwise negatively affect the long-term financial return to beneficiaries.

More than 96% of endowment land in Idaho is accessible by foot, watercraft, or vehicle, with about 2.3 million acres available for hunting, fishing, hiking, camping, or other recreation. A map of accessible land can be found at www.idl.idaho.gov. There are currently 112 miles of designated and signed trails on endowment lands that are actively managed.

To help protect endowment land, IDL installed many new "Welcome" signs showing guidelines and marking trails approved for both motorized and non-motorized use. Trails created by users over time that are not compatible with the endowment mission are rehabilitated and identified as unavailable for recreation.

Partnerships and funding through the Off Highway Vehicle (OHV) program and the Idaho Fish and Game MOU assist with mitigating recreation impacts and, where appropriate, allow for improvements to existing opportunities.



# **ENDOWMENT FORESTRY**

IDL manages about one million acres of endowment timberland, which make up about 6% of forests in Idaho. However, IDL contributes approximately 23% of the timber harvested in the state. Standing inventory sampling is key to this effort. Over the years, inventory methods have included sampling additional plots, trees, and locations, on a more robust schedule around the state. We have also started to utilize remote sensing inventory methods to fill in any inventory gaps and look at change over time.

#### **FY21 HIGHLIGHTS**

180 ACTIVE TIMBER SALES

591.9 MMBF UNDER CONTRACT


**20** PURCHASERS OF TIMBER SALES

IDL foresters protect our renewable timber resources by managing the land, harvesting the trees, planting new trees, and repeating. A large portion of the annual income for the endowment trusts is derived from the sale and harvest of timber. With undivided loyalty to endowment beneficiaries, we are committed to ensuring endowment forests remain strong, healthy, fire resilient and productive for generations to come.

IDL's FY22 Annual Sales plan was approved at the April Land Board Meeting. Comments from purchasers of endowment timber sales regarding IDL's FY22 Sales plan included:

"A large portion of the sawlog volume brought into mills each year originates from IDL sales. IDL Timber Sales program is a critical component of logs supply and longterm viability."

"Our lumber producing infrastructure as well as the timber harvesting and hauling infrastructure depend on these vital and predictable harvest levels to maintain viability and to make economic investments for the future."



302 mmbf = \$79.7**TIMBER HARVESTED MILLION** 

Approximately 126,000 acres of endowment timberland were flown using LiDAR technology and another 152,000 acres of Digital Aerial Photogrammetry (DAP) were collected. This data assists foresters in developing a comprehensive forest inventory and establishing harvest roads.





PRE-COMMERCIALLY THINNED 2,373

18,875 Homes can be constructed with endowment timber harvested last year



Prepared 4,930 acres for future regeneration efforts

Collected 556 bushels of cones

# **ENDOWMENT REAL ESTATE & LEASING**

Grazing, farming, conservation, residential cottage sites, wind energy, mineral extraction, oil and gas production, and commercial sites – these are just a few of the ways nearly 2.5 million acres of endowment land can be put to work, generating vital funding for endowment beneficiaries.

In FY21 IDL brought in just over \$7.3 million in gross revenue for the endowment beneficiaries from leases and permits.



The department continues to explore new ways to generate revenue for the beneficiaries. IDL is in the process of negotiating an alternative energy lease for approximately 3,000 acres of endowment land for the Elmore County Alternative Energy project.

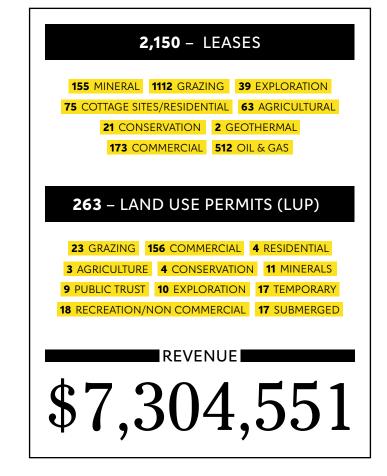
Other real estate activities include acquiring, exchanging, and selling targeted endowment land, which includes cottage sites, commercial properties and transitional land. In FY21, IDL sold 18 Priest Lake cottage sites with \$11.8 million in proceeds deposited into the land bank.

Money in the land bank can be reinvested into new endowment lands such as forestland and road easements. Approximately 73 miles of road easements were acquired in FY21 for just over \$67,000. Almost 30 miles of those easements came at no cost to the endowments. The easements provide new, full legal access to endowment land so we can manage the land and harvest timber. In some cases, acquiring access also allows recreational access to otherwise inaccessible parcels.

In FY21, the department performed due diligence on four land exchange projects, one each in eastern, northern, central and the southwest portion of the state. To move forward with a land exchange there must be value for value in the exchange, it must block up existing endowment lands, add or improve access to existing endowment lands, and add acres to the total endowment land portfolio.



















## ADVANCING WITH TECHNOLOGY

IDL is committed to transparency and providing the public easy access to information.

Geospatial information systems (GIS) makes more information available at the click of a mouse than ever before. What is GIS? It is a tool for capturing, storing, analyzing and managing geographic data (maps), and it allows interactive queries.

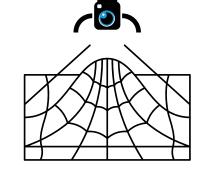
New this year is a Geoportal webpage on the IDL website dedicated to interactive maps for a wide variety of topics. The public can easily locate state owned land, endowment land access, IDL Area Offices, multiple fire related maps, and much more.

Tree Inventory mapping and strategic planning for endowment timber is now more accurate than ever thanks to 3D mapping. The remote sensing team uses Light Detection and Ranging (LiDAR) technology and National Agriculture Imagery Program (NAIP) derived stereo imaging on IDL timberland. Better information means better management of our forests providing a guaranteed stream of timber for industry, a better stream of income for the endowments, and sustainable forests for generations to come.

Unmanned aircraft systems (UAS) flights have helped firefighting, and timber health and management. Thermal fire mapping drone flights locate wildfire hotspots allowing firefighters to concentrate on the most dangerous areas. Drone flyovers for endowment lands helps map forest health issues, provides pre and post-harvest comparison and log deck aerial scaling. UAS flights, combined with data analysis, can also provide rock pit volume calculations for the leasing team.

New technology has improved bridge inspection methods, ensuring the safety of operators and the public on endowment lands. Using the newest wetland engineering methods, water flows were returned year round to Fry Creek near Boville. The \$250,000 grant restoration project focused on improving fisheries, water quality, and forested landscapes.

Embracing technology will continue to move us forward in our efforts to serve the endowment beneficiaries, the public, and our many partners.





# **PROJECTS WITH OUR PARTNERS**

IDL, federal, state, county and private partners look for opportunities to work together on many levels with the overarching goals of healthy forests and protected communities. Idaho's Shared Stewardship Initiative creates No Boundaries Forestry through partner collaboration and active management.

The Idaho Good Neighbor Authority (GNA) has had several years of success, setting high standards for how IDL works with federal land managers. IDL partners with the USDA Forest Service (USFS) through GNA to increase the pace and scale of forest restoration on federal land. Idaho's Shared Stewardship Initiative expands the partnerships to all land ownership.

Landowner Assistance is another way IDL partners to get important work done and keep private forests healthy. IDL Forestry Assistance staff work with private landowners to plan the active management of their forests and to implement fuels-reduction treatments that protect their homes and communities.

Idaho Department of Lands (IDL) works with partners to help manage and protect forest and rangelands throughout the state. Nature does not recognize ownership or manmade boundaries, so partnerships are vital for enhancing forest health, protecting water quality, and fighting wildfires.

As Idaho grows, developers often look to private forestlands for new subdivisions. For private forest landowners that would like to keep their forests intact, IDL works with a number of partners to keep working forestlands working through the Forest Legacy Program. Collaborating with land-trust organizations, conservation groups, non-profits and others, private landowners can sell their development rights, but continue owning and working the land and paying local property taxes.

Fire protection is vital in keeping our communities safe. IDL protects 6.3 million acres of state, private and some federal lands from fire. Partnering brings added success on the ground. We work alongside the two timber protective associations, and local fire departments, and have off-set agreements with the USFS and Bureau of Land Management (BLM). Rangeland Forest Protection Associations (RFPA) depend on IDL for equipment and training so they can protect their homes and businesses on the range.

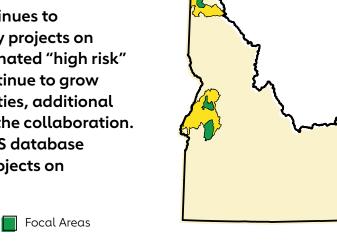
By working with partners, IDL works to keep Idaho's forests resilient and productive while protecting our communities from wildfire.



# IDAHO SHARED STEWARDSHIP INITIATIVE

Idaho's Shared Stewardship Initiative continues to coordinate and implement cross-boundary projects on private, state and federal forestland designated "high risk" for catastrophic wildfire. Partnerships continue to grow and strengthen, with the BLM, private utilities, additional counties and conservation groups joining the collaboration. A newly developed landowner-tracking GIS database allows partners to track the progress of projects on private forestlands.

Idaho Shared Stewardship Priority Landscape



In the northern Priority Landscape, 2,905 acres of the Idaho Panhandle National Forests (IPNF) were harvested, thinned or received fuels-treatment, with 492 acres administered by IDL's GNA foresters. Another 6,500 acres will be treated in the IPNF's Scattered Lands project. Outreach and landowner assistance resulted in 170 acres on 40 parcels of private forestland treated near the Scattered Lands in Bonner County. The Scattered Lands focal area has been identified by the USFS Northern Region as its "Shared Stewardship Pilot Project" showcasing Idaho's successes.

Shared Stewardship funded treatments of windthrown slash on 70 acres of endowment land and over 40 acres of fuel breaks around the community of Pine Cove.

In the southern Priority Landscape, the Boise and Payette National Forests have implemented harvesting or fuels-treatment operations on 12,502 acres, with 1,020 acres administered by IDL's GNA foresters. Almost 70 acres were treated on neighboring private forestlands in Valley County. Approximately 28 state-owned acres were thinned adjacent to the Tamarack ski resort and will serve as a demonstration site for more than 300 nearby private landowners. Additional private forestland projects are scheduled for 2022.

Additional federal and state funding in 2021 allowed for two "shared" Forest Service managers working in IDL offices to coordinate cross-boundary projects, and two GNA-Shared Stewardship foresters to provide landowner assistance and administer GNA sales.

# It takes all of us.

The group effort known as
Shared Stewardship is taking place
in many states. Idaho is leading the
way nationally, addressing more than
6 million acres of forestland designated as
high-risk for potential catastrophic
wildfire and insect and disease
outbreaks. It takes the support and
participation of all forest owners
- federal, state, industrial
and family forest
landowners - to
reach this goal.



# Why do I need to get involved?

Without private landowner participation, Idaho could be left with a patchwork of isolated forest improvements in high-risk areas. Mitigating the risk of severe damage by insects or wildfire is only successful if everyone treats their acres. What you do or don't do affects your neighbor; what your neighbor does or doesn't do affects your land.

# What needs to be done?

Wildfire can be catastrophic and threaten communities if forestlands are overgrown with too many trees, thick underbrush, or have unhealthy or dying trees. Shared Stewardship allows collaboration to figure out what is needed and finding the right tools to fit the task at hand. A variety of treatments can be used, based the individual situations, they include:

- Pre-harvest thinning
- Timber harvests
- Masticate underbrush
- Remove unhealthy trees
- Create fuel breaks
- Weed projects

# How do I begin?

Contact your local IDL Area Supervisory office and tell them you want to be involved.

# What is it all about?

- Planning together, regardless of ownership
- IDL & the USFS sharing staff and resources
- Looking at the landscape as a whole
- Finding ways to bring money and resources together
- Making communities safer
- Financial commitment from partners

# Treatment can be expensive, what if I don't have the money?

We are all in this together. Private Forestry Specialists are available to help develop management plans. Financial assistance and grants are available to help make forest management more affordable for private and industrial lands.

# Who is part of this effort?

IDL, USFS, NRCS, BLM, multiple counties, several county soil and water conservation districts, private utility companies, Idaho Forest Owners Association, industrial forestland owners, individual landowners, and conservation groups.









United States
Department of
Agriculture

Natural Resources Conservation Service





For more info scan the code or visit www.idl.idaho.gov/noboundariesforestry/shared-stewardship

# **IDAHO GOOD NEIGHBOR AUTHORITY**

Idaho pioneered the use of the Good Neighbor Authority (GNA) when it was authorized in 2015. GNA empowers IDL to collaborate with federal agencies, allowing efficient state forestry practices and IDL personnel to help increase the pace and scale of management on federal land.

Activities allowed under GNA include hazardous fuels treatments, insect and disease control, reforestation, habitat improvement, road improvement, treatment monitoring, and project planning and preparation.

Revenue generated from GNA timber sales offset IDL program costs to carry out work on federal lands and fund additional restoration planning and management activities. IDL and the Forest Service have partnered to sell more than 86 million board feet of timber since 2016.

Forest insects and disease do not recognize ownership boundaries and create possible wildfire threats to communities and private property within the wildland urban interface. IDL and the Forest Service have teamed up on several projects to fight insects and diseases. One example is the 8,770 acre Little Red Goose Forest Resilience Project, a few miles West of McCall on the Payette National Forest. The project will reduce the threat of a large-scale bark beetle outbreak following the recent Douglas-fir tussock moth infestation. IDL is assisting in 630 acres of vegetation treatments through the Rocky Goose GNA timber sale which will reduce the density of forest stands and retain tree species most resilient to insects and diseases.

Maintenance of forest roads are critical to ensuring access for forest management operations, wildfire response, and recreation.


Significant improvements were made to Idaho Panhandle National Forest roads on the Bonners Ferry Ranger District through the Black Boulder GNA timber sale. The sale also included crushing and stockpiling of 10,000 cubic yards of rock within the project area to be used for future road maintenance and repairs on the Forest

All projects completed under GNA must comply with both state and federal laws and regulations, including the National Environmental Policy Act (NEPA) and the Endangered Species Act. IDL is helping to expedite restoration projects on federal lands by assisting with project planning through a wide range of environmental surveys and data collection.

#### **FY21 HIGHLIGHTS**

IDL SOLD 8 GNA TIMBER SALES, TREATING 2,230 ACRES OF FEDERAL LAND, YIELDING MORE THAN 22.4 MILLION BOARD FEET OF TIMBER.

IDL AWARDED 31 CONTRACTS
VALUED AT MORE THAN \$830,000 TO
PRIVATE SECTOR CONTRACTORS
TO ASSIST WITH RESTORATION
WORK ON FEDERAL LANDS.





# **LANDOWNER ASSISTANCE**

Idaho Department of Lands partners with private forest landowners and communities with the common goal of improving forest health. Healthy forests are more resistant to fire, insect, and disease threats. Last year IDL assisted 13 partners using \$2,661,362 in federal grant dollars to perform fire hazard mitigation work.

Private forestland owners can partner with IDL's Private Forestry Specialists (PFS) for assistance with forest management plans, tree planting, mitigating forest health issues, and applying for cost share assistance. IDL also provides educational sessions covering a broad range of forestry topics. In 2021, PFSs provided 1,375 technical assists to private landowners covering 21,139 acres.

IDL provides information regarding insect and disease trends throughout Idaho. This knowledge helps IDL and its partners plan appropriately across landscapes. COVID prevented the annual Aerial Detection Survey, but staff successfully completed ground surveys covering 1,130,912 acres.

Forest health experts offered 56 training events serving 1,512 participants. They also provided 48 onsite visits and fielded 215 requests for forest health

Urban forests within our communities reduce air and noise pollution, conserve water and energy, increase property values, reduce soil erosion, beautify areas, and improve human health. IDL supports and assist communities in managing tree canopy health and improving community forestry programs.

Last year 100 communities reached out to IDL for assistance. Tree inventories help cities know the type and health of trees in the community and provide information for management and planning. To date 142,803 trees have been inventoried using the Idaho TreePlotter program.

Assisting our private and community partners helps to fulfill the IDL mission of providing professional assistance to the citizens of Idaho to use, protect, and sustain their natural resources.



1,375
TECHNICAL ASSISTS TO PRIVATE LAND OWNERS



covering 21,139 acres

**56** training sessions REACHING 1,512 PEOPLE

# - Forest Health Surveys -

951,786 ACRES FOR GYPSY MOTH, 95.838 ACRES FOR DOUGLAS-FIR TUSSOCK MOTH, 1,506 ACRES FOR BARK BEETLE/WOOD BORER


33 cities WITH MANAGED URBAN FORESTS total population: 824,831

142,803 -



NUMBER OF URBAN AND COMMUNITY TREES INVENTORIED WITHIN IDAHO TREEPLOTTER

3 INSTITUTIONS ENROLLED IN THE TREE CAMPUS HIGHER EDUCATION AWARD PROGRAM: LEWIS-CLARK STATE COLLEGE, NORTH IDAHO COLLEGE, AND **COLLEGE OF SOUTHERN IDAHO.** 





# PARTNERING TO KEEP WORKING LANDS WORKING

Working forests provide both economic and environmental benefits. Forestland owners often face a dilemma, sell their land for development to make its value liquid, or retain it and harvest merchantable trees over time. Idaho's Forest Legacy Program (Legacy) gives them an alternative.

Legacy provides the opportunity for landowners to voluntarily grant a conservation easement. The program compensates the landowner for the development rights of the land, the landowner keeps possession of the land, pays property taxes, and continues to sustainably manage the land.

Idaho has conserved 102,439 acres of working forestland across the state since 2003. The landowner benefits, but so does the public. Legacy easements promote sustainable forest management and protect wildlife habitat, water quality, scenic viewsheds, and 85% of the land (87,242 acres) is open for public

The money to pay for conservation easements does not come out of taxpayer dollars. Funding comes from the Land and Water Conservation Fund – royalties paid by energy companies for drilling for oil and gas on public land on the Outer Continental Shelf.

Private landowners work with IDL, in partnership with the USDA Forest Service and land trust organizations. Legacy is a competitive grant program requiring a 25% non-federal match component. All the non-federal matching funds have generously been provided to IDL from our project partners. Since 2003, Idaho has received \$47 million dollars for projects totaling over \$68.5 million.

#### 2021 ACCOMPLISHMENTS

recreation.

ACQUIRED 2 CONSERVATION EASEMENTS COVERING 1,252 ACRES OF PRIVATE FORESTLAND

RECEIVED \$6.0 MILLION IN GRANT FUNDING FOR THE MOYIE RIVER CORRIDOR PROJECT ENCOMPASSING 7,700 ACRES OF PRODUCTIVE TIMBERLAND AND PROVIDING PUBLIC RECREATION ACCESS.

## FIRE MANAGEMENT

Fire preparedness and firefighting responsibilities are some of the most visible functions of Idaho Department of Lands. The department implements policies to prevent, prepare for, and fight wildland fires on more than 6 million acres of state, private, and federal forests and rangelands in Idaho.

Partnerships take fire protection to a higher level in Idaho and bring more success on the ground. IDL works side by side with two timber protective associations, has agreements with volunteer and local fire departments, and multiple agreements with the USFS and Bureau of Land Management (BLM).


IDL provides rigorous training for its firefighters. Fire managers also offer training to local fire districts and Rangeland Fire Protection Associations (RFPA). In 2021, IDL trained Idaho National Guard members in wildland firefighting, qualifying them to assist in a firefighting capacity across the nation.

The IDL Fire Cache is a partner in providing interagency fire suppression resources, equipping wildland firefighters with tents, chainsaws, water pumps and all types of equipment during fire season. As each item is returned, the cache cleans, refurbishes and prepares items to go out again. Meticulous equipment maintenance keeps firefighters safe and effective.

IDL partners with federal agencies to help equip local fire districts and RFPAs. The Volunteer Fire Assistance Grant program gives thousands of dollars to local fire districts for a wide variety of equipment and supplies. Other programs provide military surplus vehicles, equipment and supplies to local fire districts and RFPAs at no cost.

Fire prevention plays an important role in educating the public through public engagement and outreach. IDL frequently teams with other agencies and cooperators to spread the prevention message.

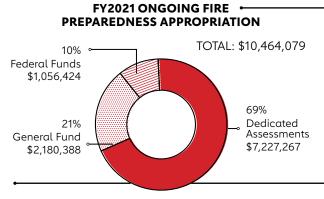
IDL's fire management helps protect and preserve important endowment timber assets as well as millions of acres of private and federal forestland.




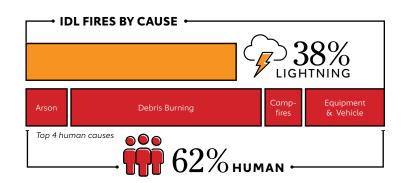
# **2021 FIRE SEASON**

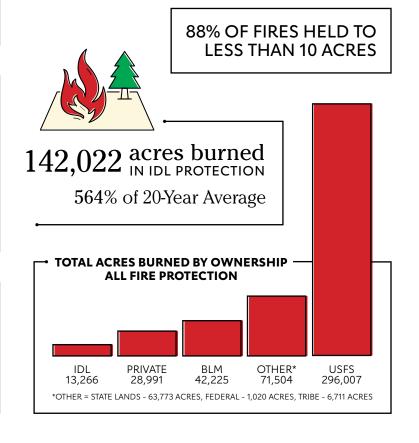
408 FIRES

AVERAGE FIRE COST \$146,814 MEDIAN FIRE SIZE 0.25 ACRE











# **PROTECTING NATURAL RESOURCES**

IDL provides professional assistance to Idahoans, helping them use, protect and sustain their natural resources.

The department administers the Forest Practices Act (FPA), to promote active forest management and ensure the health of forest soil, water, vegetation, wildlife and aquatic habitat is maintained while helping landowners manage their forests sustainably.

Hazard management after logging reduces wildfire risk to forests by removing piles of treetops and limbs, while allowing enough debris to remain to enrich the soil. In 2021 IDL issued 2,160 hazard management compliances.

In Idaho, closed fire season is May 10 through October 20 and a state burn permit is required for individuals living outside city limits who burn for any reason - including crop residue burning. The permits are available at no cost at BurnPermits.idaho.gov. A state burn permit provides landowners direction on burning safely, while ensuring firefighters aren't sent on false alarms, allowing fire resources to be available when truly needed. In 2021 nearly 14,000 state burn permits were issued.

IDL investigates all uncontrolled wildfires as required by Idaho Code § 38-107. In the course of investigation, if a fire is started willfully or negligently, IDL is directed by statute to pursue cost recovery for suppression efforts.

These combined efforts help to protect Idaho's forests and natural resources from wildfire.



# **LAKES & RIVERS**

Idaho's lakes and rivers have played an important historic role in Idaho, providing not only water but transportation, commerce, and recreation. The number of those who play and live along the waterways increases as Idaho's population and tourism increases.

## FY21 HIGHLIGHTS

ENCROACHMENT PERMITS **542** issued, **10,578** active

SUBMERGED LAND LEASES 17 new, 176 active

SUBMERGED LAND EASEMENTS


3 new, 130 active

Under the Public Trust Doctrine, the Land Board and IDL are responsible for protecting the public's use of 61 navigable lakes and 30 navigable rivers, as well as holding title to the beds of these waterways on behalf of Idaho's citizens.

As the population and recreation demands increase, so do demands for docks, marinas, shore stabilization, and other encroachment permits and leases. IDL staff work with waterfront owners, dock builders, and other state and local agencies to protect navigable waters and property rights while ensuring development and construction along these waters is done fairly and within Idaho statute.

IDL processed 542 encroachment permits in 2021. For each application, IDL notifies the adjacent landowner. Certain applications also require public notice. Objections from these notifications resulted in 8 hearings to take testimony and make a more informed decision.

The management of this program is not funded through general tax dollars. Instead, it is completely funded by fees and rents collected from the permits, easements, and leases IDL administers on lakes and rivers.



# MINING REGULATORY AND ASSISTANCE

Mining has played a historic role in Idaho, with the discovery of gold resulting in the establishment of the Idaho territory in 1863. Mining is now a \$1 billion industry annually in Idaho. It provides high paying jobs in the communities where they are needed the most. In 2020, Idaho ranked #9 globally for mineral investment attractiveness and #1 globally for policy perception.

IDL administers the Idaho Dredge and Placer Act and the Mined Land Reclamation Act. Regulatory oversight promotes effective, environmentally responsible mining. It allows IDL to oversee 1,574 active mines and 29 active dredge and placer operations.

#### **RECLAMATION**

All mines in Idaho are required to properly and safely reclaim the land and waterways at the end of mining. Mines provide reclamation plans and financial assurance to the IDL to ensure reclamation will be completed. In 2019 Idaho's reclamation and bonding laws were modernized, providing additional financial assurance options to industry to prevent reclamation cost shortfalls.

### ABANDONED MINES

IDL administers the Abandoned Mine Reclamation Act. There may be as many as 8,500 abandoned mines in Idaho. IDL promotes public safety by identifying dangerous orphaned mine openings, inspecting, then closing the openings. In FY21, the department inspected 2 abandoned mines and closed 2 hazardous mine openings.

MINERAL STATISTICS	NORTH	NORTH CENTRAL	PAYETTE	SOUTH WEST	EASTERN
RECLAMATION PLANS	247	158	115	314	743
DREDGE AND PLACER PERMITS	22	2	2	1	2





# IDAHO OIL & GAS CONSERVATION COMMISSION

The Idaho Oil and Gas Conservation Commission (OGCC) is a five-member commission appointed by the governor with regulatory authority over oil and gas in Idaho. The OGCC is tasked with implementing the Oil and Gas Conservation Act, advancing the public interest in the orderly development of the state's oil and gas resources, while at the same time recognizing the responsibility of local governments to protect the public health, safety, and surface and groundwater.

Idaho's oil and gas field came online just as the global industry was slowing down. No matter the level of activity in the field, having the right level of oversight is vital to encouraging an industry while protecting Idaho's natural resources.



Chairman Betty Coppersmith Petroleum Engineer



Vice Chairman Ray Hinchcliff Petroleum Engineer



Marc Shigeta
Payette County
Commissioner



**Dustin Miller**Idaho Department of Lands Director



James Classen Geologist



# **IDAHO BOARD OF SCALING PRACTICES**

Log scaling is a system of measuring logs after they are harvested to determine their financial value. Most timber in the state is bought and sold based on log scale.

The Idaho Board of Scaling Practices enforces log scaling (measurement) standards prescribed by statute and regulation to ensure professional quality log scaling for the benefit of Idaho timber interests.

The board tests and licenses log scaling practitioners and periodically subjects them to routine, unannounced check scales at their place of employment to assure proficiency. The board also administers log brand registrations and the disposition of prize (abandoned) logs.

An executive director and check scaler headquartered in the Idaho Department of Lands Coeur d'Alene Staff Office carry out the board's directives. Funding for the board is derived from assessment fees levied on the scale of forest products harvested within the state and from licensing and registration fees.

Appointed by the governor, board members represent industry, logging, and private landowner interests.



#### **BOARD MEMBERS**

Dustin Miller Chairman
Jack Buell Vice Chairman
H. Larry Stewart Secretary
Gerry Ikola:: Trevor Stone
Brett Bennett:: Alan Harper

#### **EXECUTIVE DIRECTOR**

Shawn Inman Russel (Russ) Hogan Retired Nov. 2021

# **ACCOUNTANT'S STATEMENT**

We have examined and prepared the data presented in this annual report in accordance with generally accepted accounting standards and affirm it is true and accurate and reflects the activity of the Idaho Department of Lands and the State Board of Land Commissioners during fiscal year 2021.

Debbie Buck | Financial Officer

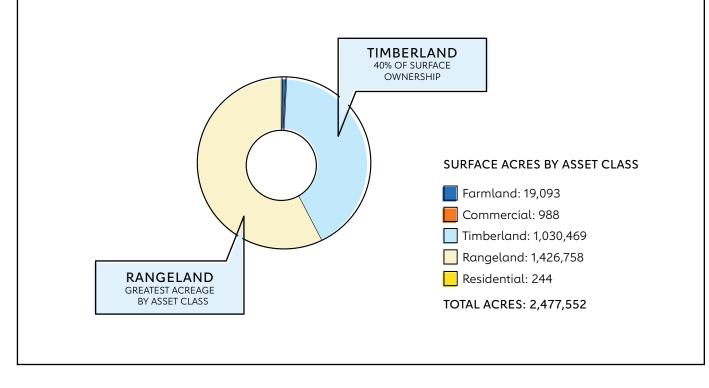


39

General Fund Misc Pass Through Funds Dedicated Land Funds: Forest Resources Lands, Minerals, Range Oil & Gas Fire Management Board of Scaling Support Services Indirect Cost Recovery Community Forestry Trust	\$95,185 339,260 5,908,256 1,215,980 5,900 6,445,320 226,492 31,250	\$6,094,229 0 2,569,360 1,466,583 64,970 4,993,658
Pedicated Land Funds: Forest Resources Lands, Minerals, Range Oil & Gas Fire Management Board of Scaling Support Services Indirect Cost Recovery	5,908,256 1,215,980 5,900 6,445,320 226,492	2,569,360 1,466,583 64,970
Forest Resources Lands, Minerals, Range Oil & Gas Fire Management Board of Scaling Support Services Indirect Cost Recovery	1,215,980 5,900 6,445,320 226,492	1,466,583 64,970
Lands, Minerals, Range Oil & Gas Fire Management Board of Scaling Support Services Indirect Cost Recovery	1,215,980 5,900 6,445,320 226,492	1,466,583 64,970
Oil & Gas Fire Management Board of Scaling Support Services Indirect Cost Recovery	5,900 6,445,320 226,492	64,970
Fire Management Board of Scaling Support Services Indirect Cost Recovery	6,445,320 226,492	,
Board of Scaling Support Services Indirect Cost Recovery	226,492	4,993,658
Support Services Indirect Cost Recovery	,	
Indirect Cost Recovery	31 250	260,877
ŕ	31,230	1,197,039
Community Forestry Trust	285,277	327,039
	11,617	7,715
Subtotal Dedicated Funds	14,130,092	10,887,242
Fire Suppression	5,529,920	26,031,800
Federal Funds	3,878,008	3,748,231
Endowment Funds:		
*Earnings Reserve	87,301,653	26,895,549
**Permanent by Endowment		
Public School	2,055,755	0
Agricultural College	3,914	0
Charitable Institutions	47,524	0
Normal School	59,369	0
Penitentiary	7,601	0
School of Science	54,591	0
State Hospital South	10,312	0
University of Idaho	13,640	0
Capitol Commission	206,438	0
**Permanent Sub-Total	2,459,144	0
Subtotal Endowment Funds	89,760,797	26,895,549
Grand Total	\$113,733,263	\$73,657,052

# ENDOWMENT LAND STATUS – SURFACE ACRES BY ASSET CLASS

Endowment	Farmland	Commercial	Timberland	Rangeland	Residential	<b>Grand Total</b>
Agricultural College	352.55	0	15,216.24	17,957.85	0	33,526.64
Capitol Permanent	0	9.80	7,227.71	45.20	0	7,282.71
Charitable Institutions	37.75	2.87	63,170.92	14,033.73	0	77,245.27
Normal School	62.16	153.02	45,049.66	15,746.94	9.28	61,021.06
Penitentiary	477.41	8.91	27,134.94	1,293.55	0	28,914.81
Public School	17,404.73	666.02	734,156.21	1,350,585.68	223.84	2,103,036.48
School of Science	192.35	136.67	63,630.06	11,533.42	0	75,492.50
State Hospital South	18.08	0.69	32,250.95	3,660.78	11.00	35,941.50
University of Idaho	547.84	10.01	42,632.47	11,901.04	0	55,091.36
Total	19,092.87	987.99	1,030,469.16	1,426,758.19	244.12	2,477,552.33



#### LAND NET INCOME BY ASSET CLASS By Asset Class FY21 Net Income Acres Farmland 19,093 \$296,962 Commercial \$331,461 Timberland 1,030,469 \$59,723,490 Rangeland 1,426,758 \$688,866 244 (\$1,718) Residential 2,477,552 \$61,039,060

ENDOWMENT LANDS AND FUND – FY21 VALUES & NET RETURNS						
	FY21 Value	FY21 Net Return				
Endowment Lands	\$1,475,759,677	4.87%				
Endowment Fund	\$3,107,842,560	29.19%				
Combined	\$4,583,602,237	20.25%				

#### ENDOWMENT TRUST LANDS – INCOME STATEMENT

	Public School	Agricultural College	Charitable Institutions	Normal School	Penitentiary
Asset Class/Endowment Revenue *					
Timberland	\$47,106,556	\$1,533,295	\$4,620,142	\$3,518,137	\$5,952,770
Farmland	458,492	2,459	6,187	9,093	20,825
Rangeland	2,423,412	35,606	77,956	45,886	6,571
Residential Real Estate	1,383,395	0	1	5,824	0
Commercial Real Estate	114,400	2	14	446,088	103
Oil and Gas Rentals and Bonuses	7,843	80	0	720	0
Minerals Rentals and Bonuses	79,387	160	3,014	4,602	295
Total Revenue	51,573,485	1,571,602	4,707,314	4,030,349	5,980,564
Less: Expenses**					
Timberland	15,139,249	288,267	1,345,421	953,109	659,830
Farmland	179,578	16.877	1.780	2,625	6,472
Rangeland	1,902,119	22,452	44,285	27,509	3,754
Residential Real Estate	1,340,318	0	0	37,609	0
Commercial Real Estate	62,990	1	15	287,988	2,562
Oil and Gas Rentals and Bonuses	112,867	1,226	476	9,548	178
Minerals Rentals and Bonuses	529,416	2,216	19,997	28,302	2,795
Total Expense	19,266,537	331,038	1,411,975	1,346,688	675,591
Net Income by Asset Class					
Timberland	31,967,307	1,245,028	3,274,721	2,565,028	5,292,940
Farmland	278,913	(14,418)	4,408	6,468	14,353
	,	13,155	,	,	,
Rangeland Residential Real Estate	521,293	,	33,671 1	18,377	2,817 0
	43,078	0 2	·	(31,785)	· ·
Commercial Real Estate	51,410	_	(2)	158,100	(2,459)
Oil and Gas Rentals and Bonuses	(105,024)	(1,146)	(476)	(8,828)	(178)
Minerals Rentals and Bonuses  Total Net Income	(450,029) <b>\$32,306,948</b>	(2,056) <b>\$1,240,564</b>	(16,983) <b>\$3,295,339</b>	(23,699) <b>\$2,683,661</b>	(2,500) <b>\$5,304,972</b>

<sup>\*</sup>Direct program revenue includes only Earnings Reserve funds. \*\*Includes all expenses related to Permanent Fund proceeds.

#### ENDOWMENT FUND – PERMANENT FUND REVENUE BY ENDOWMENT AND ASSET CLASS

	Public School	Agricultural College	Charitable Institutions	Normal School	Penitentiary
Timber	\$211,225	\$3,914	\$16,306	\$12,607	\$6,979
Farmland	0	0	0	0	0
Rangeland	500	0	0	0	0
Commercial Office/Retail	0	0	0	0	0
Residential	0	0	0	0	0
Oil and Gas	31,306	0	0	0	0
Minerals	1,812,724	0	31,218	46,762	622
Total by Endowment	\$2,055,755	\$3,914	\$47,524	\$59,369	\$7,601

#### LAND BANK REVENUE BY ENDOWMENT

	Public School	Agricultural College	Charitable Institutions	Normal School	Penitentiary
Revenue Total by Endowment	\$12,157,163	\$0	\$0	\$113,038	\$0

#### ENDOWMENT TRUST LANDS – INCOME STATEMENT

	School of Science	State Hospital South	University of Idaho	Capitol***	Total
Asset Class/Endowment Revenue *					
Timberland	\$7,668,514	\$3,919,527	\$7,023,338	\$0	\$81,342,279
Farmland	233	2,144	20,541	0	519,974
Rangeland	51,205	116,607	56,752	0	2,813,994
Residential Real Estate	337	203,263	0	0	1,592,820
Commercial Real Estate	5	373,339	0	0	933,951
Oil and Gas Rentals and Bonuses	80	160	100	0	8,983
Minerals Rentals and Bonuses	1,070	320	804	0	89,652
Total Revenue	7,721,444	4,615,360	7,101,535	0	87,301,653
Less: Expenses**					
Timberland	1,311,156	810,706	952,168	158,883	21,618,789
Farmland	329	624	14,727	0	223,012
Rangeland	29,534	62,903	32,564	9	2,125,128
Residential Real Estate	0	216,611	0	0	1,594,538
Commercial Real Estate	580	234,719	10,845	2,791	602,491
Oil and Gas Rentals and Bonuses	1,484	2,260	1,613	45	129,697
Minerals Rentals and Bonuses	8,986	3,212	6,685	286	601,894
Total Expense	1,352,070	1,331,034	1,018,602	162,013	26,895,549
Net Income by Asset Class					
Timberland	6,357,358	3,108,821	6,071,170	(158,883)	59,723,490
Farmland	(96)	1,521	5,814	0	296,962
Rangeland	21,670	53,704	24,188	(9)	688,866
Residential Real Estate	337	(13,349)	0	0	(1,718)
Commercial Real Estate	(574)	138,620	(10,845)	(2,791)	331,461
Oil and Gas Rentals and Bonuses	(1,404)	(2,100)	(1,513)	(45)	(120,715)
Minerals Rentals and Bonuses	(7,916)	(2,892)	(5,881)	(286)	(512,242)
Total Net Income	\$6,369,374	\$3,284,326	\$6,082,933	(\$162,013)	\$60,406,104

<sup>\*\*\*</sup>Unlike the other endowments, timber sale revenues accrue to the permanent fund rather than the reserve.

#### ENDOWMENT FUND – PERMANENT FUND REVENUE BY ENDOWMENT AND ASSET CLASS

	School of Science	State Hospital South	University of Idaho	Capitol	Total by Asset Class
Timber	\$23,547	\$8,295	\$10,966	\$198,875	\$492,714
Farmland	0	0	0	0	0
Rangeland	0	0	0	7,161	7,661
Commercial Office/Retail	0	0	0	0	0
Residential	0	0	0	1	1
Oil and Gas	0	0	0	0	31,306
Minerals	31,045	2,017	2,675	400	1,927,462
Total by Endowment	\$54,591	\$10,312	\$13,640	\$206,438	\$2,459,144

#### LAND BANK REVENUE BY ENDOWMENT

	School of Science	State Hospital South	University of Idaho	Capitol	Total by Asset Class
Revenue Total by Endowment	\$0	\$97,654	\$27,806	\$0	\$12,395,660

# **ENDOWMENT FUND**

Annual distributions to endowment beneficiaries come from land revenues and earnings on the investment of those revenues. While Idaho Department of Lands manages the land assets, the Endowment Fund Investment Board manages the invested funds.

The financial information below is excerpted from the audited financial statements located at efib.idaho.gov.

#### STATE OF IDAHO ENDOWMENT FUND – STATEMENT OF ACTIVITIES – FOR THE YEAR ENDED JUNE 30, 2021

	Public School	Agricultural College	Charitable Institutions	Normal School	Penitentiary
Permanent Net Position					
Permanent Net Position, BOY	\$1,124,833,127	\$32,832,571	\$125,271,671	\$115,199,821	\$55,636,442
Program Revenues:					
Receipts from Dept. of Lands	10,264,378	3,914	47,525	12,677,693	7,601
Income from Investments	25,890,301	755,708	2,883,379	2,651,556	1,280,585
Total Program Revenue	36,154,680	759,622	2,930,904	15,329,249	1,288,186
Transfer to Earnings Reserve	0	0	0	0	C
Transfer from Earnings Reserve	11,551,000	3,005,000	2,827,000	1,000	3,000
Increase (Decrease) in Net Position	47,705,680	3,764,622	5,757,904	15,330,249	1,291,186
Permanent Net Position, EOY	1,172,538,806	36,597,193	131,029,575	130,530,070	56,927,628
Earnings Reserve Net Position					
Earnings Reserve Net Position, BOY	340,339,241	14,624,757	46,079,826	38,414,004	18,829,349
Program Revenues:					
Receipts from Dept. of Lands	50,180,207	1,568,063	4,623,857	4,078,958	5,965,71°
Income from Investments	408,086,906	13,309,641	47,451,632	45,878,177	21,720,895
Total Program Revenues	458,267,113	14,877,704	52,075,488	49,957,135	27,686,606
Program Expenses					
Distribution for Expenses-IDL	19,266,537	331,038	1,411,975	1,346,688	675,59°
Distribution for Expenses-EFIB	7,373,660	237,780	854,738	774,946	379,504
Distributions to Beneficiaries	52,586,400	1,551,600	5,991,600	5,334,000	2,500,800
Total Program Expenses	79,226,597	2,120,418	8,258,313	7,455,634	3,555,895
Net Program Revenue	379,040,516	12,757,286	43,817,175	42,501,501	24,130,712
Transfer to Permanent Fund	(11,551,000)	(3,005,000)	(2,827,000)	(1,000)	(3,000
Transfer from Permanent Fund	0	0	0	0	(
Increase (Decrease) in Net Position	367,489,516	9,752,286	40,990,175	42,500,501	24,127,712
Earnings Reserve Net Position, EOY	707,828,757	24,377,043	87,070,001	80,914,505	42,957,060
TOTAL NET POSITION	\$1,880,367,563	\$60,974,236	\$218,099,576	\$211,444,575	\$99,884,688

#### STATE OF IDAHO ENDOWMENT FUND – STATEMENT OF ACTIVITIES – FOR THE YEAR ENDED JUNE 30, 2021

	School of Science	State Hospital South	University of Idaho	Capitol	Total
Permanent Net Position					
Permanent Net Position, BOY	\$119,882,355	\$94,508,877	\$104,759,964	\$34,026,440	\$1,806,951,268
Program Revenues:					
Receipts from Dept. of Lands	54,591	11,119,521	13,666	212,166	34,401,055
Income from Investments	2,759,334	2,175,312	2,411,282	9,796,613	50,604,070
Total Program Revenue	2,813,925	13,294,833	2,424,948	10,008,779	85,005,125
Transfer to Earnings Reserve	0	0	0	(1,561,900)	(1,561,900)
Transfer from Earnings Reserve	3,000	2,000	1,293,000	0	18,685,000
Increase (Decrease) in Net Position	2,816,925	13,296,833	3,717,948	8,446,879	102,128,225
Permanent Net Position, EOY	122,699,280	107,805,710	108,477,912	42,473,319	1,909,079,493
Earnings Reserve Net Position					
Earnings Reserve Net Position, BOY	40,151,063	44,977,025	37,006,577	8,909,285	589,331,126
Program Revenues:					
Receipts from Dept. of Lands	8,393,196	4,680,509	6,844,852	136,502	86,471,855
Income from Investments	45,419,181	41,618,983	40,150,650	2,367,251	666,003,316
Total Program Revenues	53,812,378	46,299,492	46,995,502	2,503,753	752,475,17
Program Expenses					
Distribution for Expenses-IDL	1,352,070	1,331,034	1,018,602	162,013	26,895,548
Distribution for Expenses-EFIB	804,056	705,435	710,548	213,115	12,053,782
Distributions to Beneficiaries	5,420,400	6,369,600	4,766,400	2,450,000	86,970,800
Total Program Expenses	7,576,526	8,406,069	6,495,550	2,825,128	125,920,130
Net Program Revenue	46,235,851	37,893,423	40,499,952	(321,375)	626,555,04
Transfer to Permanent Fund	(3,000)	(2,000)	(1,293,000)	0	(18,685,000
Transfer from Permanent Fund	0	0	0	1,561,900	1,561,900
Increase (Decrease) in Net Position	46,232,851	37,891,423	39,206,952	1,240,525	609,431,94
Earnings Reserve Net Position, EOY	86,383,914	82,868,448	76,213,528	10,149,810	1,198,763,06
TOTAL NET POSITION	\$209,083,195	\$190,674,158	\$184,691,440	\$52,623,129	\$3,107,842,560



# **ENDOWMENT FUND**

